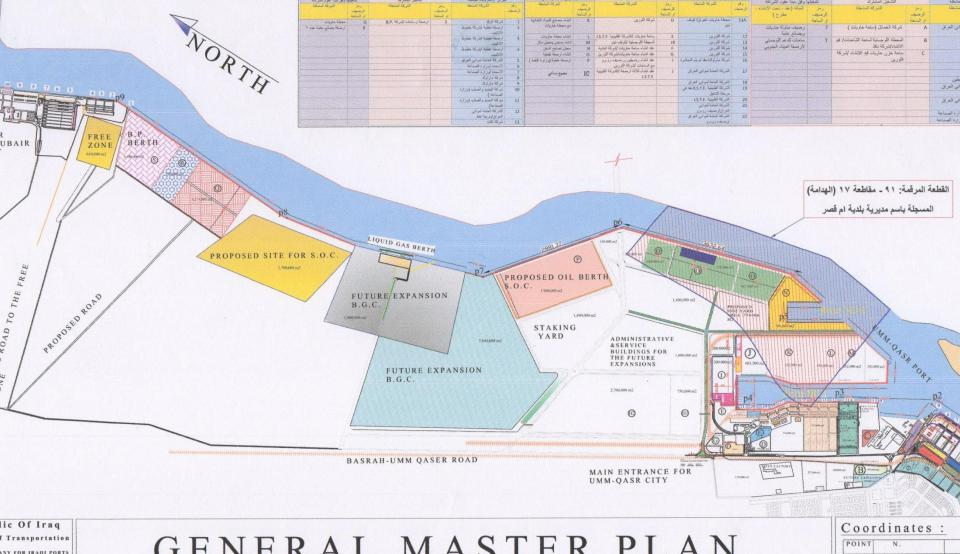
THE Infrastucture in Iraqi commerical port, the development them and your outlook on the future of their performance



GENERAL MASTER PLAN

REVISIONS:

FOR PORTS OF: UMM-QASR AND KHOR AL ZUBAIR.

SCALE: 1:250

UNITES : METERS

SHEET NO 10F1

SHEET TITLE : GENERAL MASTER PLAN LOCATION : BASRAH/UMM - QASER/KHOR

AL ZUBAIR

DRAWING TYPE : EXISTED /PROPOSAL

DRAWINGS

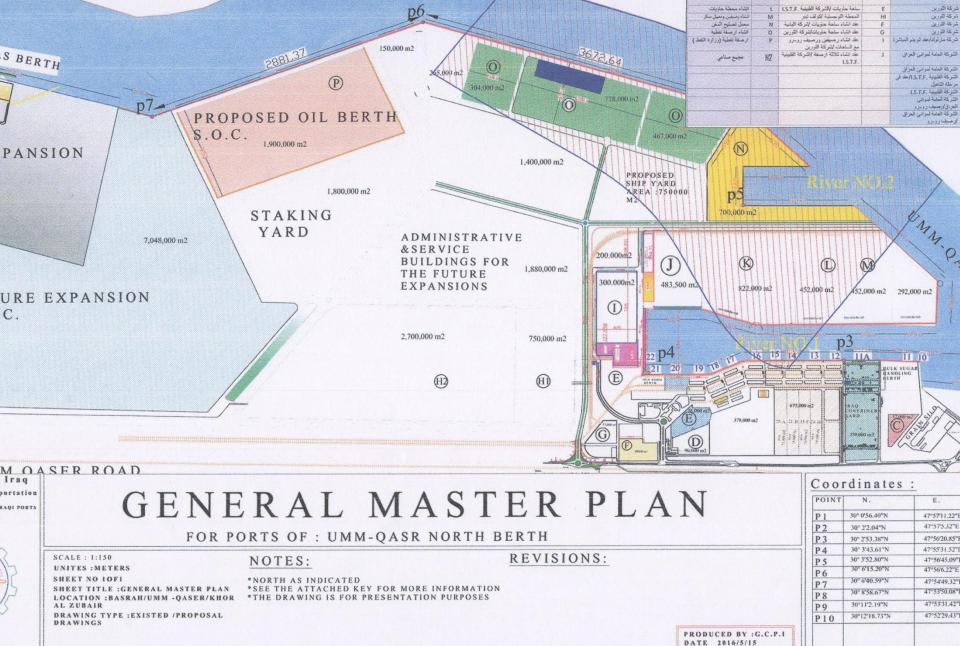
NOTES:

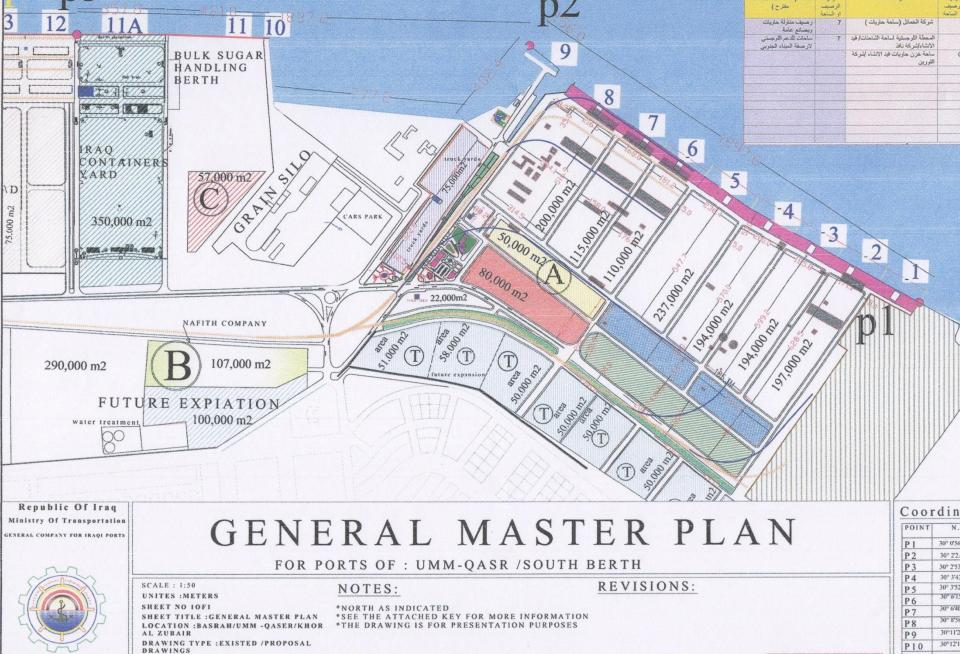
*NORTH AS INDICATED *SEE THE ATTACHED KEY FOR MORE INFORMATION

*THE DRAWING IS FOR PRESENTATION PURPOSES

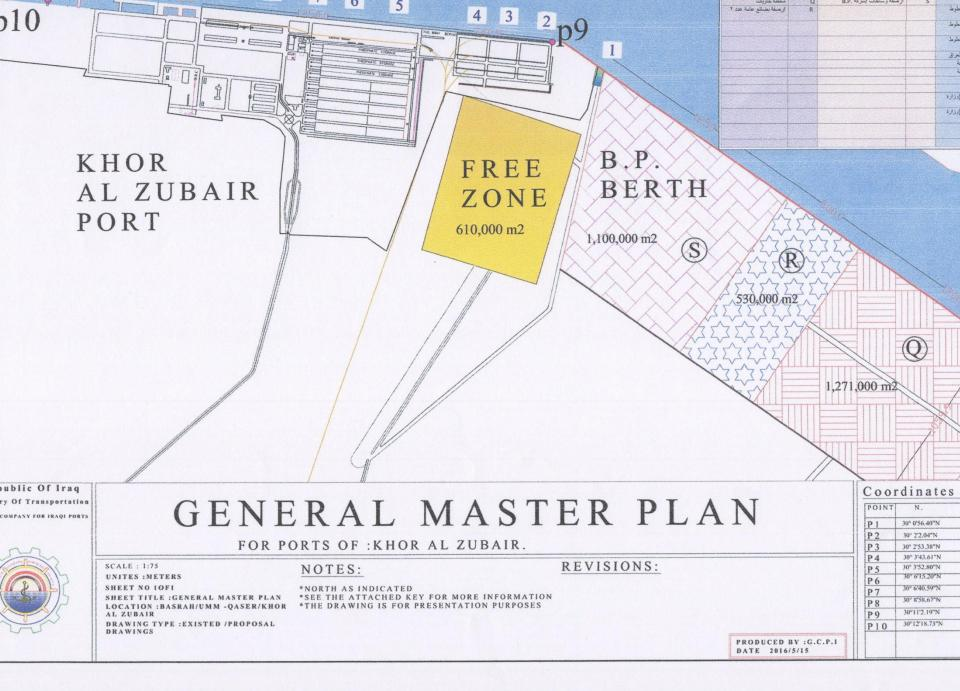
PRODUCED BY : G.C.P.I DATE 2016/5/15

POINT	N.	100
PI	30° 0'56.40"N	47
P2	30° 2'2.04"N	47
P3	30° 2'53.38"N	47
P4	30° 3'43.61"N	47
P 5	30° 3'52.80"N	47
P6	30° 6′15.20″N	47
P7	30° 6'40.59"N	47
P8	30° 8'58.67"N	47
P9	30°11'2.19"N	47
P10	30°12'18.73"N	47

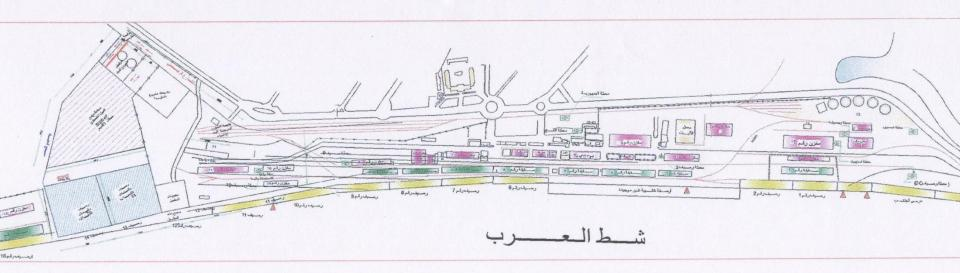




PRODUCED BY :G.C.P.I DATE 2016/5/15







blic Of Iraq Of Transportation MPANY FOR IRAQI PORTS



GENERAL MASTER PLAN

FOR PORTS OF : AL MAQAL PORT

SCALE: 1:50 UNITES : METERS

SHEET NO 10F1 LOCATION : BASRAH/AL MAQAL DRAWING TYPE : EXISTED / PROPOSAL

DRAWINGS

NOTES:

*NORTH AS INDICATED

*SEE THE ATTACHED KEY FOR MORE INFORMATION *THE DRAWING IS FOR PRESENTATION PURPOSES

REVISIONS:

Coordinates: POINT

PRODUCED BY :G.C.P.I

